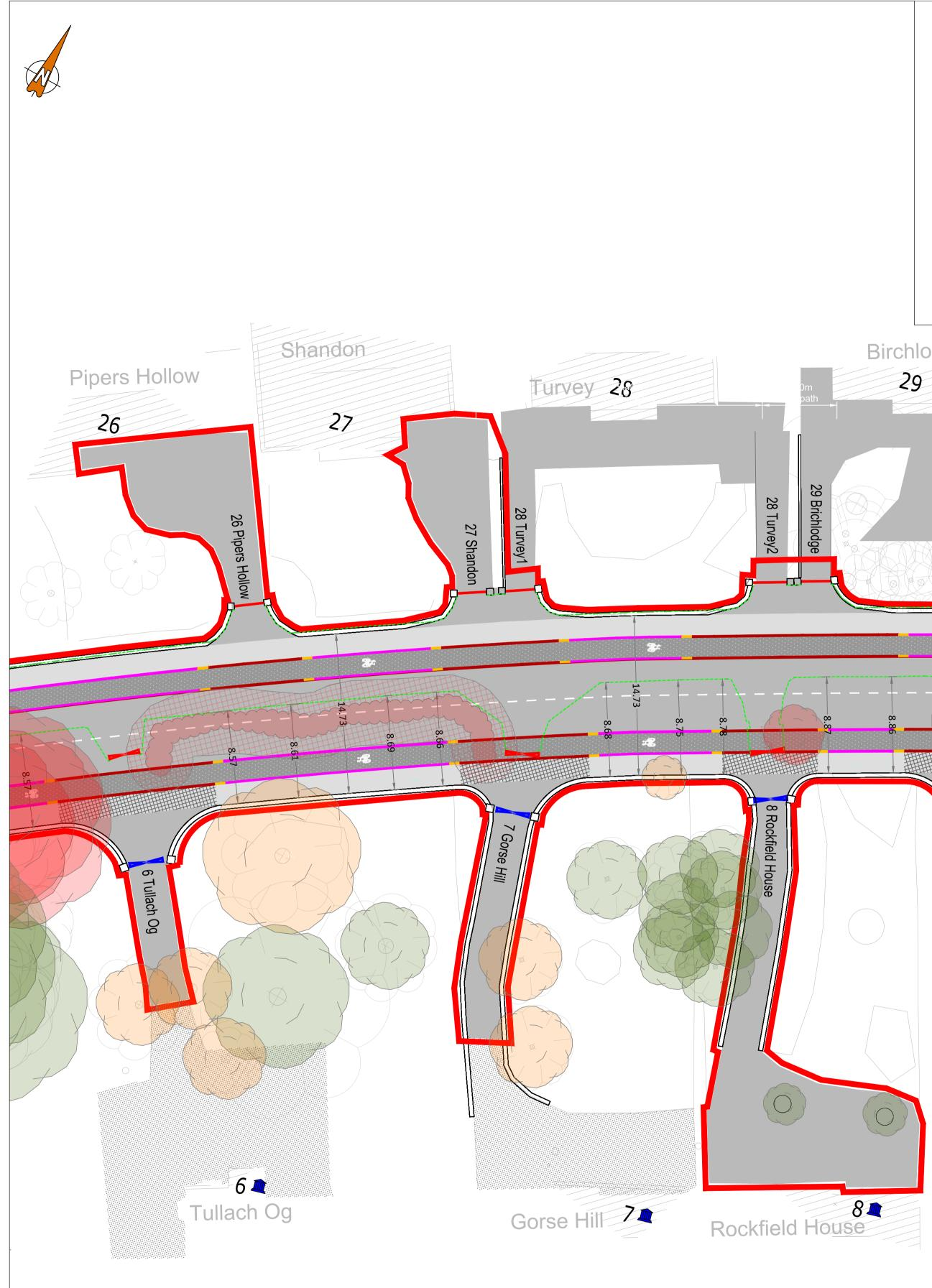


NOTES		LEGEND		
HOUSES AFFECTED:		SITE BOUNDARY		
No. 1	No. 12 Highfield	PROPOSED CARRIAGEWAY CONSTRUCTION		
No. 2	No. 13 Sorrento	PROPOSED FOOTPATH		
No. 3	No. 14 Coill Mhuire	PROPOSED CYCLE LANE (ON ROAD)		
		PROPOSED CYCLE TRACK (OFF ROAD)		
No. 4	No. 15 Woodlawn	KERB 60mm		
No. 5 - Tullog Og	No. 16 Birnam Wood	KERB 25mm		
No. 6 Gorse Hill	No. 17 Alverne	KERB TRANSITION		
No. 7 Rockfield House	No. 18 Dunkeld	PROPOSED TRAFFIC FOOTPATH		
No. 8	No. 19 Arravanna	EXISTING BOUNDARY		
No. 9 Zoar	No. 20 Crossroads	PROPERTY AFFECTED	1	
No. 10 Torc	No. 21	EXISTING GATE		
No. 11 Knockmore	No. 22 Greenpark	PROPOSED WALL BRIDGE	66666666	
		EXISTING EDGE OF ROAD		
		EXISTING TREE TO BE REMOVED	\bigcirc	
		EXISTING TREE AT RISK	()	
		EXISTING TREE TO BE MAINTANEID	(\tilde{o})	

Chkd by	Rev No. Date	Revision Note	Drn by	Chkd by		
JM						
JM						
JM						O'CONNOR
ZB					Me dlr	MULTIDISCIPLINAR Civil / Structural / Environmen
					Comhairle Contae County Council	
						Dubin Once. 9 Flus
						Tel: +353 (0)1 868
						Dublin Landan Dalf



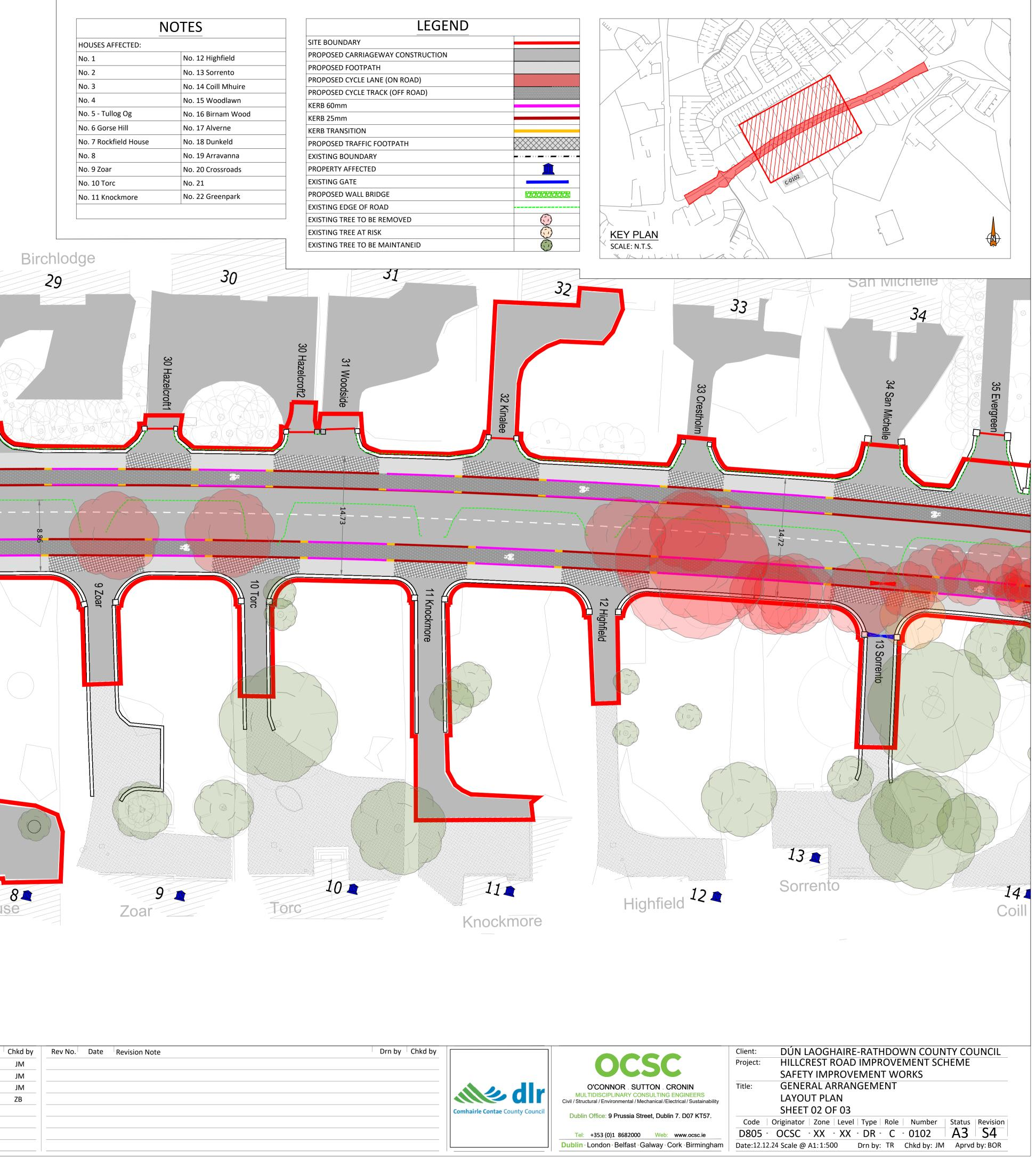
LAYOUT PLAN

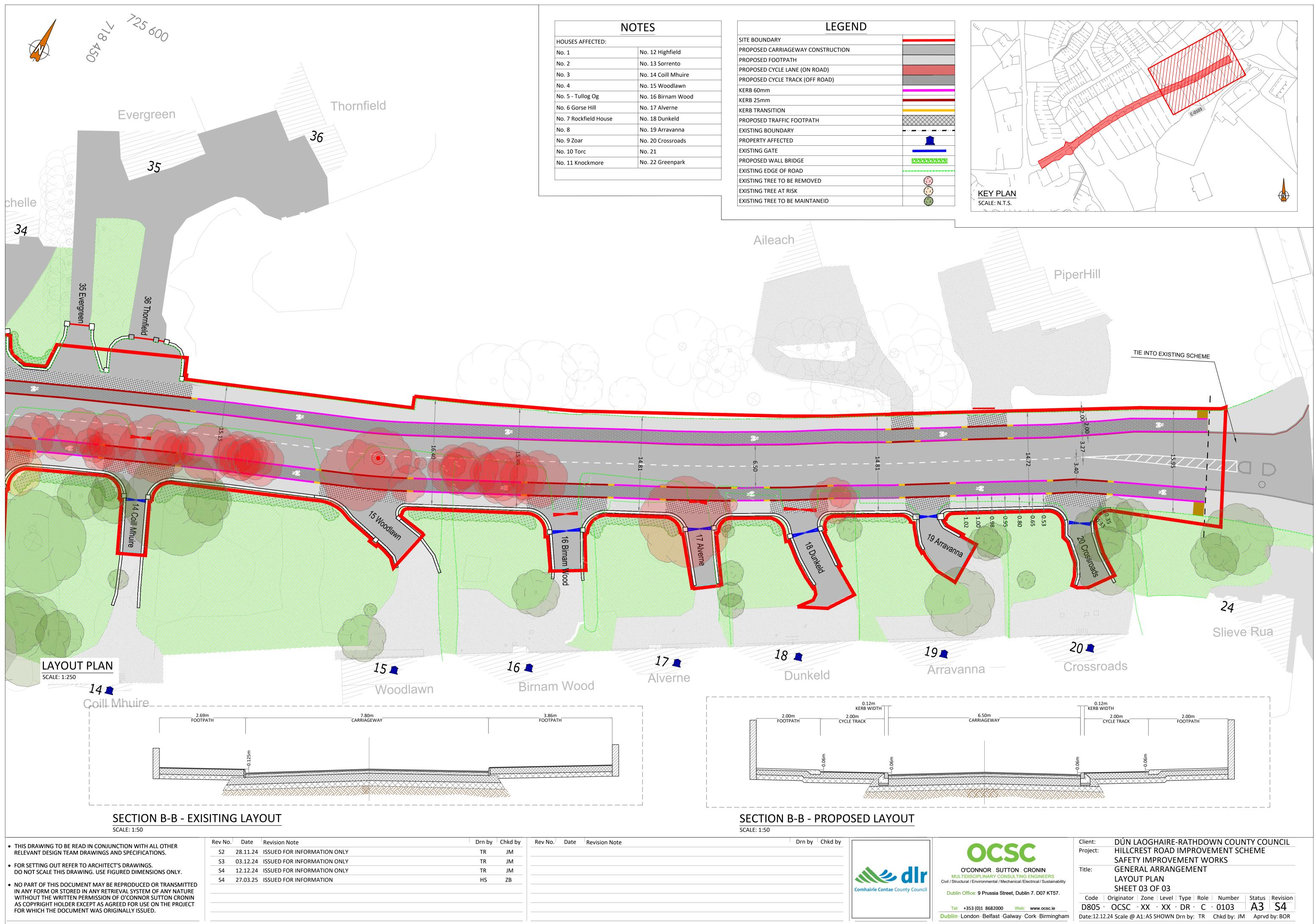
SCALE: 1:250

- THIS DRAWING TO BE READ IN CONJUNCTION WITH ALL OTHER RELEVANT DESIGN TEAM DRAWINGS AND SPECIFICATIONS.
- FOR SETTING OUT REFER TO ARCHITECT'S DRAWINGS. DO NOT SCALE THIS DRAWING. USE FIGURED DIMENSIONS ONLY.
- NO PART OF THIS DOCUMENT MAY BE REPRODUCED OR TRANSMITTED IN ANY FORM OR STORED IN ANY RETRIEVAL SYSTEM OF ANY NATURE WITHOUT THE WRITTEN PERMISSION OF O'CONNOR SUTTON CRONIN AS COPYRIGHT HOLDER EXCEPT AS AGREED FOR USE ON THE PROJECT FOR WHICH THE DOCUMENT WAS ORIGINALLY ISSUED.

Rev No.	Date	Revision Note	Drn by
S2	28.11.24	ISSUED FOR INFORMATION ONLY	TR
S3	03.12.24	ISSUED FOR INFORMATION ONLY	TR
S4	12.12.24	ISSUED FOR INFORMATION ONLY	TR
S4	27.03.25	ISSUED FOR INFORMATION	HS

	Γ	NOTES	LEG	GEND	
	HOUSES AFFECTED:		SITE BOUNDARY		
	No. 1	No. 12 Highfield	PROPOSED CARRIAGEWAY CONSTRUCTI	ON	
	No. 2	No. 13 Sorrento	PROPOSED FOOTPATH		
	No. 3	No. 14 Coill Mhuire	PROPOSED CYCLE LANE (ON ROAD)		
	No. 4	No. 15 Woodlawn	PROPOSED CYCLE TRACK (OFF ROAD)		
	No. 5 - Tullog Og	No. 16 Birnam Wood	KERB 60mm		
	No. 6 Gorse Hill	No. 17 Alverne	KERB 25mm		
	No. 7 Rockfield House	No. 18 Dunkeld			
	No. 8	No. 19 Arravanna	EXISTING BOUNDARY		
	No. 9 Zoar	No. 20 Crossroads			
	No. 10 Torc	No. 21	EXISTING GATE PROPOSED WALL BRIDGE		
	No. 11 Knockmore	No. 22 Greenpark	EXISTING EDGE OF ROAD		
			EXISTING LDGE OF ROAD	6	
			EXISTING TREE AT RISK		
			EXISTING TREE TO BE MAINTANEID		Image: Weight of the second
Birchl	anho				
Birchl	ouye	30	31		
		30 Hazelcroff	31 Woodside 30 Hazelcroft2	32 Kinalee	
	9 Zoar	10 Torc	11 Knockmore		12 Highfield
6)	9		10	11	
TISA	7005	T	Arc		Hi





NO	ΓES

No. 12 Highfield
No. 13 Sorrento
No. 14 Coill Mhuire
No. 15 Woodlawn
No. 16 Birnam Wood
No. 17 Alverne
No. 18 Dunkeld
No. 19 Arravanna
No. 20 Crossroads
No. 21
No. 22 Greenpark

LEGEND	
SITE BOUNDARY	
PROPOSED CARRIAGEWAY CONSTRUCTION	
PROPOSED FOOTPATH	
PROPOSED CYCLE LANE (ON ROAD)	
PROPOSED CYCLE TRACK (OFF ROAD)	
KERB 60mm	
KERB 25mm	
KERB TRANSITION	
PROPOSED TRAFFIC FOOTPATH	
EXISTING BOUNDARY	
PROPERTY AFFECTED	
EXISTING GATE	
PROPOSED WALL BRIDGE	0000000000
EXISTING EDGE OF ROAD	
EXISTING TREE TO BE REMOVED	\bigcirc
EXISTING TREE AT RISK	
EXISTING TREE TO BE MAINTANEID	

